FCEM57-1

From:
Sent: 27- Aug- 11 00:48
To: Development Plans
Subject: Extra flooding photographs Ulverston and RTA data A 590 M11M site

Follow Up Flag: Follow up Flag Status: Completed

Mr. Hudson and team,
Please find attached extra photographs regarding flooding at the rear of the
Lancastrian pub and Mountbarrow Road garage Ulverston, plus letter from Nick
Raymond dated 6th August 2008. The photograph contradicts his letter.

Also photograph of house flooding at Outcast, Ulverston 10th November 2009, this property is on the edge of the flood plain.

Norman Bishop-Rowe



Your Ref:

AmcN/60.12.41

Our Ref:

NAFR/210678/2023/2.20

2.20 SOUTH LAKELAND DISTRICT COUNCEL RECEIVED

- 6 AUG 2008

Client Services

RESOURCES

County Offices, Kendal Cumbria LA9 4RQ

Tel: 01539 773006 Fax: 01539 773415

Mobile: 07974 327110 nick.raymond@cumbriacc.gov.uk

5th August 2008

Mr Alistair McNeill South Lakeland District Council South Lakeland Hosue Lowther Street Kendal Cumbria LA9 4DL

Dear Mr McNeill

RE: Surface Water Drain, The Lancastrian Ulverston

Thank you for your letters dated 26th June and 14th July 2008 regarding the above matter.

Colleagues inspected the site on Wednesday 9th July during heavy rain and made the following observations.

"The drains on Bigland Drive and on the private pub car park are running well. There was no sign of any standing water or damage to the surface water system."

As such I do not believe that any further action, other than provide monitoring, is required.

Please do not hesitate to contact me if you have any further queries.

Yours sincerely

Nick Raymond


Area Engineer for South Lakeland

CC File

G Wheelhouse - Cumbria Highways









Evening Mail Monday November 23, 2009

ww.nwemail.co.uk

Cumbria floods special . . . Cumbria floods special .



7



WET, WET, WET: Flooding at the Rope Walk in Ulverston

FED-up councillors in Ulverston have called for a flooding summit in a bid to put an end to the problem.

Heavy rainfall regularly causes havoc in south Ulverston and did so again on November 1 after becks burst their banks.

Ulverston Town Council members vented anger about the problem when they met last week and voted to arrange a crunch meeting as soon as possible.

They have invited representatives from every level of local government, agencies with responsibility for the town's watercourses and residents affected by flooding.

Councillor Phil Lister, deputy town mayor, called for the summit after he claimed Ulverston had been failed for too long by flooding authorities. He told the meeting: "It exemplifies Ulverston is not important enough. If this was Carlisle, Kendal. Ambleside something would've been done. I propose we convene a flooding summit where we can collate our evidence, bring our photos and lay out our problems and say: 'who is responsible for this and when are you going to do something about



WATER WORRY: Severe flooding in Ulverston REF: 0413087

Councillor Jack Rice told the meeting he believed excess silt in Carter Pool where the becks run out to sea - was the main cause of the flooding.

Marian Sumpton, a resident of North Lonsdale Road, told the Evening Mail she is angry that planning applications for industrial buildings in south Ulverston continue to be accepted, despite it being a notorious flood plain.

She said: "They want to put up business units. But it's displacing all the water and when you get rising tides, high seas and all this rain we are at risk every time." Ms Sumpton added that Rascals Neighbourhood Nursery in Lund Terrace was flooded and required CHRIS WARNER REF: 0413082

the fire service to pump out water, and that the Rope Walk at Outcast was "like a stream".


The fire service confirmed it was called out on November 1 to pump water from the nursery's cellar, but Alex Mitton, nursery manager, said the water was just a "minor inconvenience".

A spokeswoman for the Environment Agency said: "There are properties at risk of coastal and river flooding in Ulverston however, these numbers are relatively small, as is the frequency of flooding.

"However, we are conducting a study in south Ulverston, looking at flood risk and how this might be managed in the future. We have met with residents of Steel Street over the last 18 months to discuss short-term options to reduce flood risk to properties in the area.

"We have investigated an option to build a raised defence here, however, this has now been ruled out as it could have adverse effects to other properties in the surrounding area. We are considering alternative options.

"We have also done some channel maintenance in Dragley Beck to help manage flood risk."









RD AT WORK: Clearing drains to relieve flood water North Lonsdale Road JOE RILEY REF: 0512070



CONISTON WATER: The Bluebird cafe is surrounded by water at Coniston
KERRIE HARVEY



RENCHED: Resident Jean Wilkinson in her house which has been hit by flood water



FLOODING: Parts of Backbarrow underwater

JOE RILEY REF: 0512119



hit by flood water
JOE RILEY REF: 0512048 IN VAIN: Sandbags fail to keep out the flood water in North Lonsdale Road JOE RILEY REF: 0512073

Flood relief fund to offer support

FLOOD relief fund has been set up to pport families affected by this week's

the fund is being led by Furness Building ciety and is in aid of the Cumbria mmunity Foundation.

The bank account was set up on Friday.

Turness Building Society chief ecutive Rob Cairns has urged people to ntribute.

He said: "We have just set it up.

"Anyone who wants to contribute to the fund can come in any branch and make a donation.

"It is just a good cause and we want to get involved."

People throughout the Lake District and West Cumbria were forced out of their homes during severe floods on Thursday and Friday.

Roads, including the A595 at Duddon Bridge, were closed and train services between Barrow and Whitehaven cancelled. Rail passengers were left stranded at stations and commuters heading for Sellafield were forced to stay at home.

A policeman was also swept to his death from a bridge in Workington by fast moving water.

For more information contact Furness Building Society Barrow branch on 01229 824560 or the Millom branch on 01229 773 671.

MAN 21/11/09





From: Bishop-Rowe, Norman

Sent: 15- Jul- 11 17:03 To: Jenkinson, Janette Cc: Airey, James

Subject: Road Traffic accident stats A 590 Hill Foot area since 2000 to April 2011

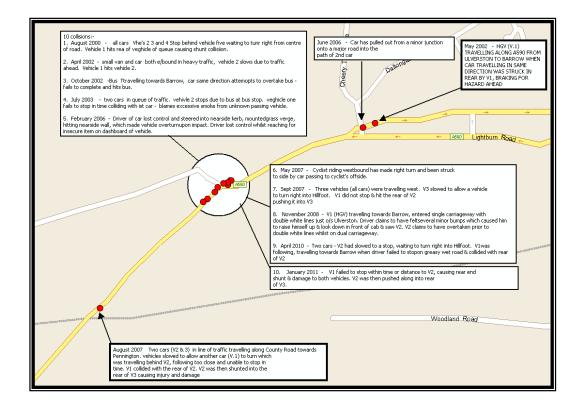
Janette,

After our discussions with the Sainsbury's chap and discussions about the sites location at Hill Foot, and my previous occupation in accident prevention. I asked a former colleague (Richard Watt Cumbria Traffic Management Department for Highways) for the accident stats from Stone Cross to Three Bridges.

I have attached his response for your information.

These are only the incidents which were either reported or Police attended.

Norman



Norman All collisions slight injury